Neighborhood Complete Streets Commission

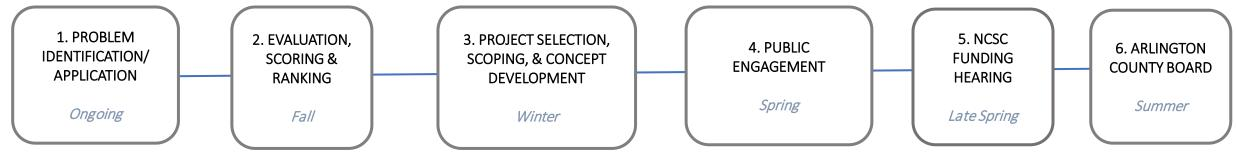
Transportation Commission – June 29, 2023

Elisa Ortiz, Chair Michelle Stafford, Program Manager



Neighborh ood Co⇔plete Streeks

NCS Proposed Project Workflow



- Online application
- Year-round

- Review applications, . collect data, scoring
- Ranked project list
- December 5, 2022 **NCSC** meeting
- Research, feasibility, preliminary concept designs for ~10 top ranked locations
- Staff advise on projects for NCSC vote to proceed
- February 27, 2023 NCSC • meeting

- Public engagement • planning & execution
- Review feedback, and • incorporate any revisions
- Complete "Concept • Plan" and cost estimate
- May-June 2023

County Board which projects are action on NCSC recommended projects for detailed design & implementation

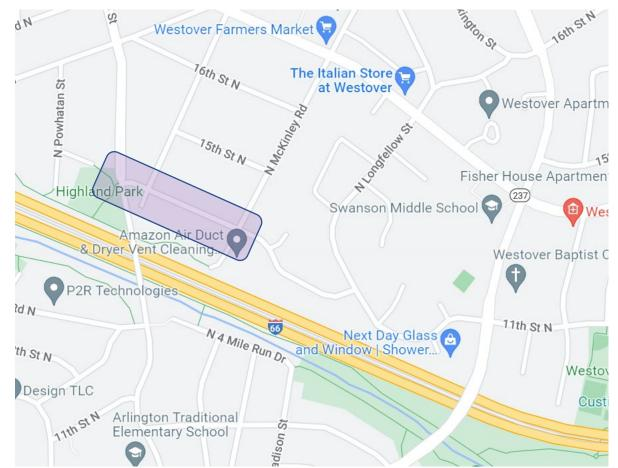
Hearing to vote

recommended

June 26, 2023

July 15/18, 2023

- Location: 14th Street North from North Ohio Street to North McKinley Road in Highland Park Overlee Knolls
- **Scope:** Install continuous sidewalk on the north side of the street, ADA curb ramps, high visibility marked crossings, and working within existing constraints
- Public Engagement: project webpage, online feedback form, fliers, virtual NCS capital projects open house, meeting on site, shared on DES communication channels
- **Points:** 48 points 4th on list
- Cost Estimate: approx. \$587,000







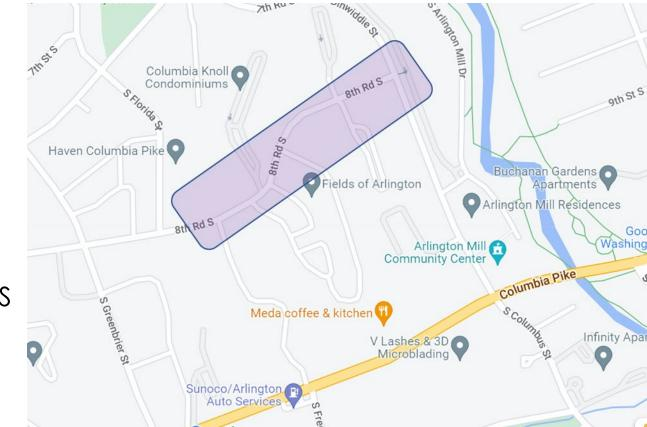


Existing on-street parking: 39

Proposed on-street parking: 23

8th Road South

- Location: 8th Road South between South Dinwiddie Street and South Greenbrier Street in Arlington Mill
- **Scope:** Install new curb extensions and, accessible curb ramps, marked crossings, and improved signage
- **Public Engagement:** project webpage, online feedback form, fliers, virtual NCS capital projects open house, shared on DES communication channels
- **Rank:** 46 points tied for 6th on list
- Cost Estimate: approx. \$478,000



8th Road South



8th Rd S & S Dickerson St

8th Rd S & S Emerson St

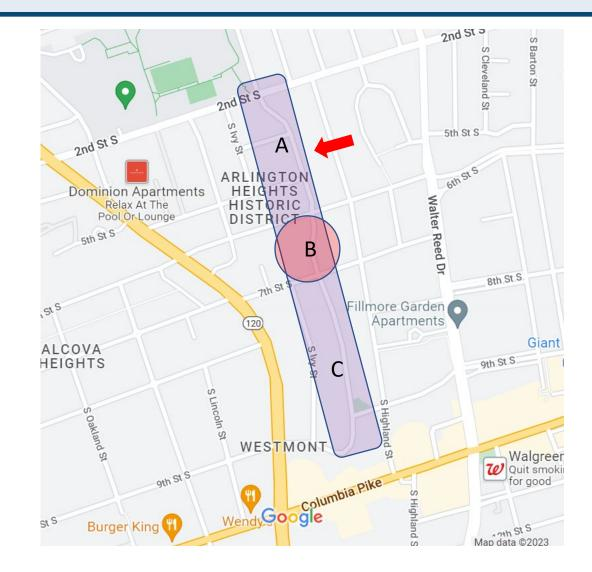
8th Road South



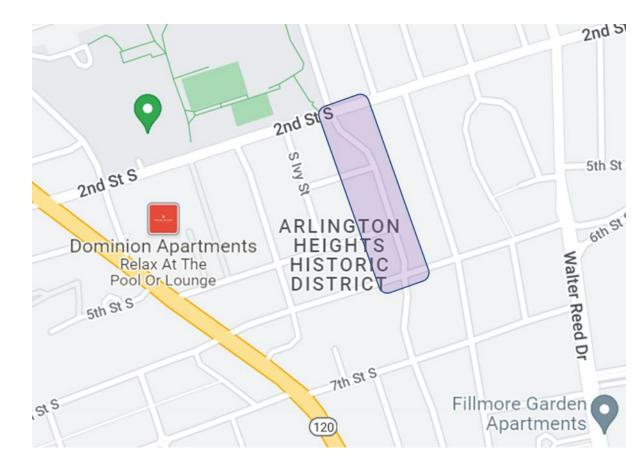
S Irving Street Corridor

 3 Separate segments originally nominated:

• Segment A: 2nd St S to 6th St S – School Slow Zone & NCS capital project candidate • Segment B: 6th St S to 7th St S – funded NCS capital project construction ~2024 Segment C: 7th St S to 9th St S – segment for future improvements (WSS has performed concrete shaving)



- Location: South Irving Street from 2nd Street South to 6th Street South in Arlington Heights
- **Scope:** Replace Carlyle lights located in 4' sidewalk with new Carlyles located in curb extensions, accessible curb ramps
- Public Engagement: project webpage with two options, online feedback form, fliers, virtual NCS capital projects open house, AHCA meeting, block meeting, shared on DES communication channels
- Rank: 51 points 2nd on list
- Cost Estimate: approx. \$522,000










Sidewalk on the east side obstructed by utility poles



Sidewalk on the west side obstructed by streetlights



Insufficient right of way available to relocate lights into the "yard" space

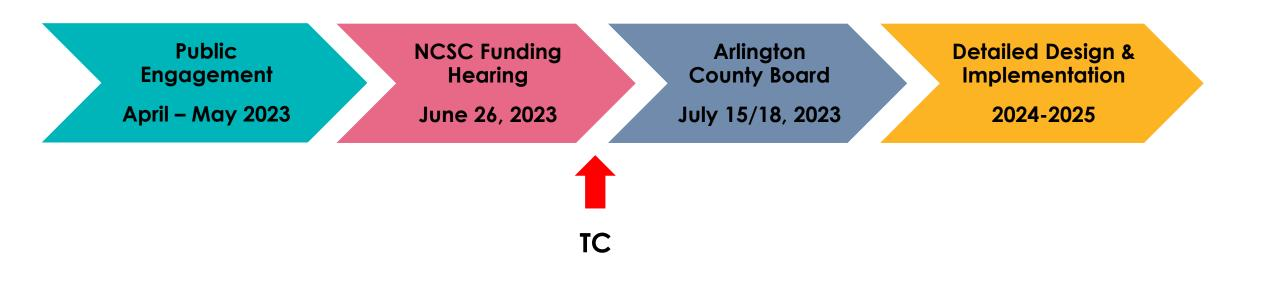


Net change to on-street parking: -6 Two lighting options presented at engagement - Carlyle lights preferred and included in proposed design

CARLYLE LIGHT (TYPICAL)

COBRA LIGHT (TYPICAL)

Proposed NCS Projects – Process



Neighborhood Complete Streets Commission

Transportation Commission – June 29, 2023

Elisa Ortiz, Chair Michelle Stafford, Program Manager



Neighborh ood Co⇔plete Streeks