Concerns about Woodlawn Park proposed stormwater vault

Beth Kiser

February 22, 2024

Arlington County Forestry and Natural Resources Commission

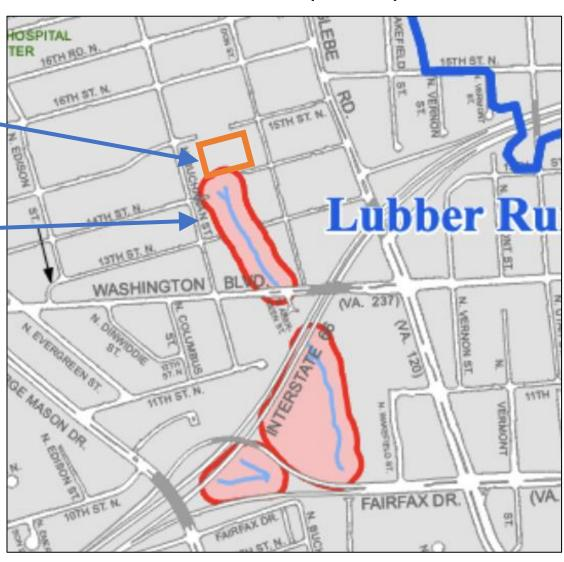
Overview

- A very large \$50M stormwater detention vault has been proposed in Woodlawn Park
- Would concentrate water flow into park, expected to overflow in the event of a > 10-year flood
- Serious concerns from neighbors, including but not limited to:
 - Concentration of flood risk for homes abutting the park; FEMA floodplain, RPA
 - Loss of park use for 2-3 years, with extreme disruption to neighbors
 - Complete excavation of north end, reversing years of restoration work
 - Violates 2023 Forestry and Natural Resources Plan: "No loss of natural land"
 - Vault does not appear necessary to make targeted inlet and pipe upgrades uphill
- Process has not included engagement of other county experts, other county priorities (e.g. FNRP and tree canopy), or investigation of non-vault alternatives, e.g., geographically dispersed upstream catchment

Resource Protection Area (RPA) in Woodlawn Park

Proposed vault

RPA boundary



Source: Arlington, VA RPA Map pdf

Data indicate entire park is a natural area

- See <u>Nature of Woodlawn Park</u> page in iNaturalist (map on right)
- 797 total observations
- 278 total species
- 87 trees and understory shrubs in the affected area
- Nesting migratory birds and bats in north end



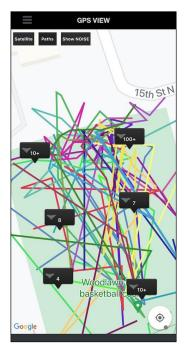


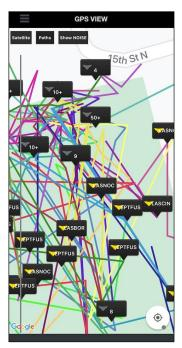
Breeding bat population in affected area

Bat Flight Data 2022-23

Woodlawn Park north end open field, 216 observations







Each line depicts an individual bat and flight path.

Successive zooms (left to right) show individual bat flight paths and IDs:

EPTFUS – Big brown bat (92 observations)

LASCIN – Hoary bat (38 observations)

LASNOC – Silver-haired bat (85 observations)

LASBOR – Eastern red bat (1 observation)

Data collected by Paul Smith using EchoMeter device by Wildlife Acoustics. IDs from ultrasonic chirp patterns.



For reference: Cardinal Elementary Site

Appendix: See Slide 8 of DES Vault Proposal Map, September 2023 (All graphics and annotations by DES)

